



STATION 3-

Stormwater Ponds, Swales & Wet Meadows

The stormwater ponds you see around you capture the runoff from the nearby buildings, driveways and parking lots and then release it slowly downstream. This decreases surging storm flows and helps to protect downstream areas from flooding. As one component of "Best Management Practices" (BMPs), the ponds work together with the swales and wet meadows around the site to improve the overall health and stability of the Millers Creek Watershed.

Swales — topographic depressions flowing across the site — convey the runoff water overland, rather than through pipes, and help slow it down before it enters the river system. The swales seen around the Plymouth-Green Innovation Community help to remove toxics such as motor oil, antifreeze, fertilizers and pet waste.

Low areas landscaped with water-loving plants, called wet meadows, are more effective than the swales, trapping the water and filtering it through plants and the soil. Water gardens are smaller versions of wet meadows.





Ver Meadow



What Can I Do?

in Replace some of your turf lawn with Michigan-native plants


Hold rain water in your rain barrel

Properly dispose of household waste
 Contact HRWC for guidance on these actions.





















STATION 1-

Runoff & Development

Rain water normally soaks into the soil to be taken up by plants or become groundwater.

Human development covers much of the ground with impervious Fluman development covers much of the ground with impervious surfaces (such as roofs, streets and parking lots), which prevents the rain water from soaking into the ground. The water, called runoff, travels directly to the streams, unfiltered, carrying with it pollutants like litter and sediments (dirt!) that can affect the health of our rivers and streams. The volume of runoff creates a forceful flow that erodes the creek, creating the steep, bare banks that you can see near Huron Parkway.

At this station, we see how the water from this parking lot or conveyed into a "retention basin" designed to slow the flow of the could and to allow it to soak into the ground and to filter out some contaminants from the parking lot that would normal 1 1 20 the Huron River. The roots of the plants in this basic mean meak down these contaminants and cleanse the water.











What Can I Do?

- ar Replace some of your turf lawn with Michigan-native plants
- Hold rain water in your rain barrel
- Minimize fertilizer and pesticide use

() Contact HRWC for guidance on these actions




Eroded Stream Banks along Huron Parkway


















































Appendix G


Stormwater Management Facility Photos

September 2002 Stormwater Management Manual

Parking Lot Examples

Site LocationPage/ SlidePCC Annex (SE Water Ave.)3OMSI, 1992 (1945 SE Water Ave.)4 & 5Troutdale Arata Creek School Site6-8SW Community Center (6820 SW 45th Ave.)9Buckman Heights Apartments (430 NE 16th Ave.)10

PCC Annex (SE Water Ave.)





Troutdale Arata Creek School Site

1. 1. 1. 1. 1. 1.

Troutdale Arata Creek School Site

Troutdale Arata Creek School Site

-



Buckman Heights Apartments (430 NE 16th Ave.)

1

Street Examples

Site Location

Page/ Slide

Seattle Street Edge Alternative Project12

SW Lodi Lane Subdivision (SW Lodi Lane & Shattuck) 13

Seattle's Street Edge Alternatives Program



After Completion - January 2001



Eco-Roofs and Roof Gardens

Site Location	Page/ Slide
SW 2nd Ave. & Market St.	15 & 16
Hamilton Apartments (1212 SW Clay St.)	17-20
Buckman Terrace Apartments (303 NE 16th Ave.)	21 & 22
Eco-Roof in Philadelphia	23

SW 2nd Ave. and SW Market St. Roof Garden

TATE

SW 2nd Ave. and SW Market St. Roof Garden





the Tax



Hamilton Apartments Eco-Roof (1212 SW Clay St.)







Eco-Roof in Philadelphia

Porous Pavement

Site Location Unknown

Unknown

Page/ Slide 25

26-28









Vegetated Swales

Site LocationPage/ SlideHawthorne Ridge Subdivision (SE 162 S. of Foster)30, 31OMSI (1945 SE Water Ave.)32BES Water Pollution Control Lab (6543 N. Burlington)33, 34

Hawthorne Ridge Subdivision (SE 162nd, South of Foster)



Hawthorne Ridge Subdivision (SE 162nd, South of Foster)



OMSI Vegetated Swale (1945 SE Water Ave.)



BES Water Pollution Control Lab (6543 N. Burlington)

Grassy Swales

Site Location	Page/ Slide
Reed College (SE 28th Ave.)	36
Russell Pond Site (NE 88th Ave. & Freemont Dr.)	37
SW Scholls Ferry Road	38

Reed College (SE 28th Ave.)



Russell Pond Site (NE 88th Ave. and Freemont Dr.)

SW Scholls Ferry Road

Vegetated Filters

Site Location

Page/ Slide

SW Community Center (6820 SW 45th Ave.) 40

SW Community Center (6820 SW 45th Ave.)

Contained Planter Boxes

Site Location

Page/ Slide

- 1100 block of bus mall, downtown Portland42
- Federal Building (1200 block of SW 3rd Ave.) 43

1100 block of bus mall, downtown Portland



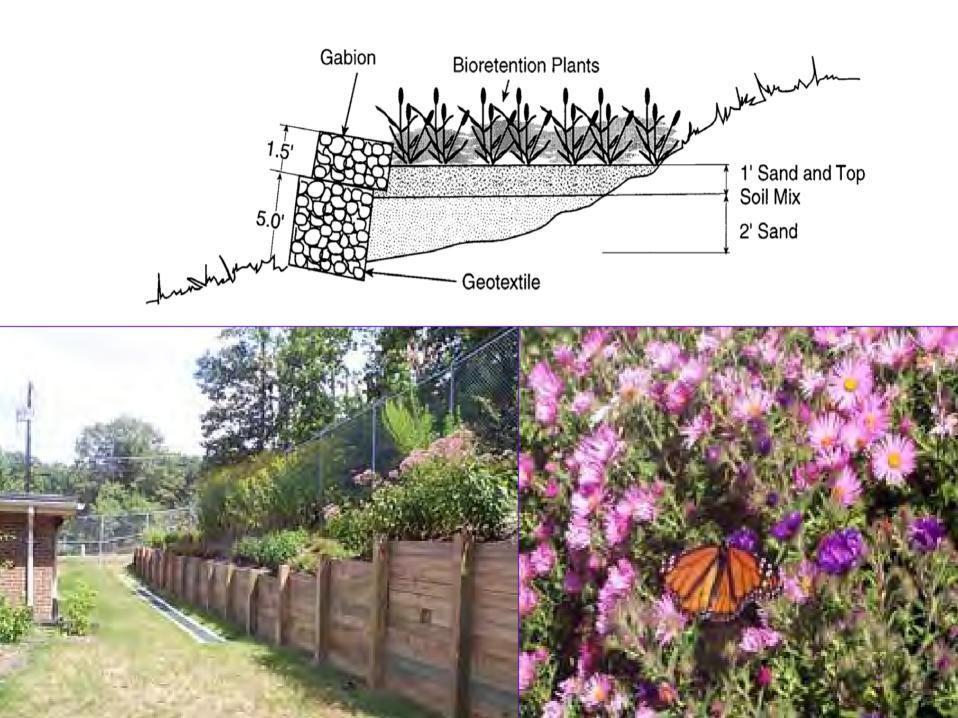
Infiltration Planter Boxes

Site Location

Page/ Slide

Unknown

45



Flow-Through Planter Boxes

Site Location

Page/ Slide

Buckman Terrace Apartments (303 NE 16th Ave.) 47-50

Ritzdorf Apartments (SE 12th Ave. & Belmont) 51





Vegetated Infiltration Basins


Site Location

Page/ Slide

Buckman Heights Apartments (430 NE 16th Ave.) 53-55



Buckman Heights courtyard infiltration basins (430 NE 16th Ave.)



Buckman Heights courtyard infiltration basin (430 NE 16th Ave.)

. I carton



Buckman Heights courtyard planter overflow (430 NE 16th Ave.)

Sand Filters

Site Location

Page/ Slide

Cascade Station (NE Airport Way & I-205) 57-60

Unknown


61



Cascade Station (NE Airport Way & I-205)

Cascade Station (NE Airport Way & I-205)








Soakage Trenches

Site Location

7123 SE Powell

Page/ Slide

63 & 64



7123 SE Powell



Wet & Extended Wet Detention Ponds

Site Location	Page/ Slide
Mill Pond (NW Mill Pond Road, Forest Heights)	66
Troutdale School Site	67-69
BES Water Pollution Control Lab (6543 N. Burling	ton) 70-73
Hawthorne Ridge Subdivision (SE 162nd, S. of Fos	ter) 74-76


Mill Pond (NW Mill Pond Rd., Forest Heights Subdivision)

80.8.23




Troutdale Arata Creek School Site

Troutdale Arata Creek School Site








BES Water Pollution Control Lab (6543 N. Burlington)





Hawthorne Ridge Subdivision (SE 162nd, S. of Foster)

THE OWNER



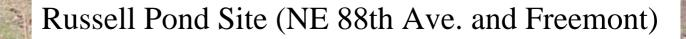
Hawthorne Ridge Subdivision (SE 162nd, S. of Foster)

Constructed Treatment Wetlands

Site Location

Page/ Slide

Russell Pond Site (NE 88th & Freemont) 78 & 79



Russell Pond Site (NE 88th Ave. and Freemont)


Tree Credit Examples

Site Location

Miscellaneous

Page/ Slide

81



SEP 27 2000





Buckman Terrace tree preservation and at grade infiltration planter (303 NE 16th Ave.)

Stormwater Re-Use: Rain Barrels, Cisterns and Storage Tanks





Portland Watersheds

